Tunnelling Association of Canada Ontario Chapter

Current and future tunnelling projects in Ontario

Presented by Andre Solecki and Dan Ifrim



PROJECTS IN PRECONSTRUCTION & CONSTRUCTION PHASE

- Coxwell Bypass
- Ashbridges Bay Outfall
- Hwy # 401 Rail Tunnel Project, Toronto, Ontario
- MTO Capital Contract 2017-5003; Calamity Creek Culvert Replacement, New Liskard, Ontario
- Burnhamthorpe Water project, Peel Region, Ontario
- Ottawa Combined Sewage Storage Tunnel (CSST)
- Eglinton Crosstown (Stations)

Coxwell By-pass Tunnel, Toronto, Ontario



- Contractor: JayDee / Michels / C&M McNally (North Tunnel Constructors)
- Owner: City of Toronto
- Engineer: Black & Veatch / RV Anderson
- Location: Downtown Toronto
- Project Status:
 - 10.6km long tunnel
 - 6.3m internal diameter
 - Entirely in Georgian Bay Formation at a depth of approximately 55m.
 - Shielded TBM (Lovsuns)
 - 5 Tunnel shafts/chambers, 11 drop shafts/adits and 2 diversion chambers.

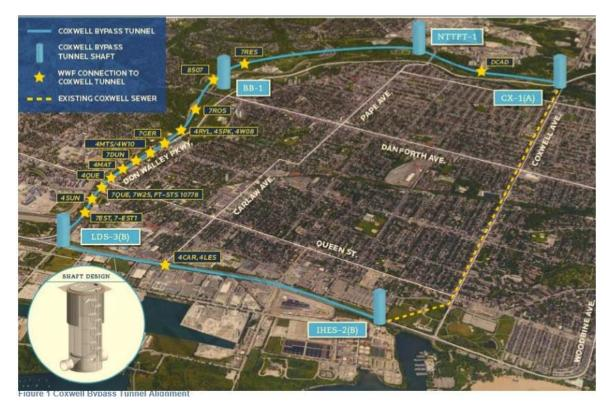


Photo Source: City of Toronto



Coxwell By-pass Tunnel, Construction Progress





Ashbridges Bay Treatment Plan Outfall (ABPTO) Tunnel

Owner: City of Toronto

Location: Downtown Toronto

Engineer: Hatch /Jacobs

Contractor: Southland Astladi JV

Project Status:

3.5km tunnel of 7m diameter (PCTL);

 entirely in soft rock/shale of the Georgian Bay Formation.

- Single Shielded TBM (Robbins)
- 85m deep shaft (14m ID)
- 50 risers in the lake (1m ID).
- Project Awarded December 2019
- Anticipated Completion: 2024







Photo Source: Hatch

Ashbridges Bay Treatment Plan Outfall (ABPTO) Tunnel







Hwy 401/409 Rail Tunnel Project

- Owner: Metrolinx/Infrastructure Ontario
- Location: Toronto, ON
- Engineer: Dr. Sauer, WSP, Amec
- Contractor: Toronto Tunnel Partners Construction JV (STRABAG Inc./EllisDon Civil Ltd.)
- Project Status:
 - New Tunnel beneath Hwy 401/409 (21 lanes of traffic)
 - SEM construction proposed
 - Instrument installation completed
 - Substantial Completion: 2021




The existing rail tunnel beneath Hwy # 401 in the Toronto area (Source Infrastructure Ontario)





Hwy 401/409 Rail Tunnel Project



MTO Capital Contract 2017-5003; Calamity Creek Culvert Replacement, New Liskard, Ontario

- The Calamity Creek Culvert replacement project consists of two parallel tunnel crossings of Hwy # 11 near New Liskard Ontario.
- The two tunnels are approximately 160m long each, 2.5m internal diameter and will be constructed using an Earth Pressure Balance TBM.
- Along with the two tunnels, there are the launch and retrieval shafts, access roads, open cut, and settlement monitoring works to be performed.
- The design build project bid on January 31, 2018 and CDB (Construction Demathieu & Bard Inc.) were low bidders and were awarded the project.
 The tunnelling will be performed by CRS Tunnelling Inc.





Burnhamthorpe Water Project, Peel Region, Ontario

Owner: Region of Peel

Location: Mississauga

Engineer: Hatch

• Contractor: Technicore Underground Inc.

Project Overview:

 Conventional tunnelling and microtunnelling

 3.8km of 3000mm diameter tunnel along Burnhamthorpe Road (between Grand Park Drive and Cawthra Rd) will house a 1500mm diameter watermain

 200m 600mm watermain (microtunnel) along Duke of York Blvd between Webb Drive and Burnhamthorpe Road

 1.4km 1200mm Sanitary Sewer (microtunnel) along Duke of York and along Burnhamthorpe Road









Burnhamthorpe Water Project, Peel Region, Ontario

Project Status:

- 1500 Watermain Tunnel
 - Shafts constructed
 - 20m tail tunnel mined with TBM
 - 31m watermain tunnel mined with TBM (in progress)
- 600 Watermain Microtunnel:
 - Shafts constructed
 - 15m mined with SPB MTBM (in progress)
- 1200 Sanitary Microtunnel
 - Shafts in construction













Ottawa Combined Sewage Storage Tunnel (CSST)

Owner: City of Ottawa

Location: Downtown Ottawa

• Engineer: Stantec / CH2M Hill

• **Contractor**: Dragados / Tomlinson

J۷

Project Status:

- Total Tunnel length: 4088m + 2199m
- Herrenknecht Double Shield Rock TBM installing 3m ID segments
- 6 major drop shafts 2-3m dia
- 6m Geology is shale
- Tunnelling is underway
- Completion estimated: 2020








Eglinton Crosstown (Stations)

Owner: Metrolinx

Location: Toronto, ON

 Contractor: Crosslinx Transit Solutions (Dragados/Aecon/EllisDon/ SNC Lavalin)

- Project Overview:
 - 15 Stations (3 mined)
 - Completion 2021
 - SEM Construction
 - Main Entrance: Cross Cut left, right, centre drifts + bench + invert
 - Secondary Entrance: Access Adit left, right drifts + bench + invert
 - Station + crossover/storage track: Full/Reduced Cavern – left, right, centre drifts + bench + invert












Eglinton Crosstown (Stations)

Photo Source: Metrolinx







Eglinton Crosstown (Stations)

Photo Source: Metrolinx







PROJECTS IN DESIGN PHASE

- YDSS Forcemain Twinning
- Snelgrove Watermains
- Halton South Georgetown Waste Water Servicing
- West Trunk Sewer Diversion
- West Brampton WM
- Fairbank-Silverthorn Storm Trunk Sewer System
- Integrated Pumping Station
- East to West Diversion Sanitary Trunk Sewer
- The West Vaughan Sewage System Project York Region
- Dickinson Road Sanitary Trunk Sewer Hamilton
- Scarborough Subway Extension
- Relief Line South
- Yonge Subway Extension



YDSS Forcemain Twinning

Owner: York Region

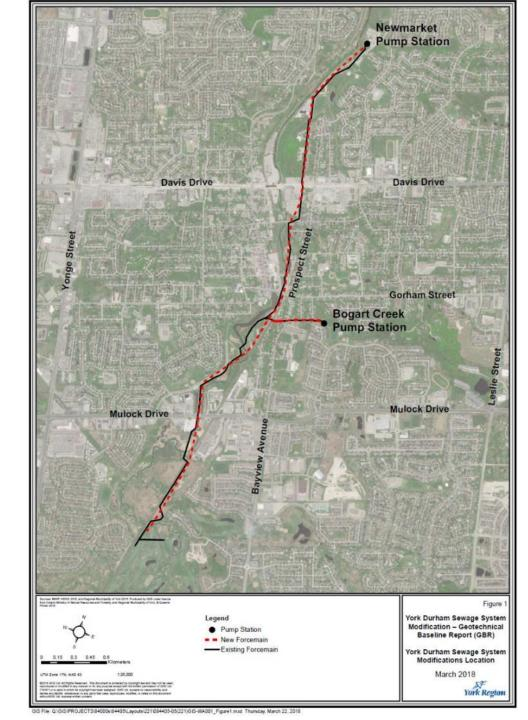
Location: Newmarket, ON

Engineer: GHD

- 5.5 km of 450 & 1050mm diameter forcemain
- Sand, silt, till, with boulders below the water table
- Approx. 5000 m of 2.5m i.d. microtunnels (8 drives).
- Tunnel Drives ranging in length from 310 to 815 m
- Several drives have curved alignment (minimum radius = 500m)
- 60 m of 1.2m i.d. microtunnel (1 tunnel drive)
- Total of 10 shafts depths range from 12 to 18 m
- 3 separate crossings of Metrolinx rail tracks
- Several crossings of East Holland River
- Second pass for installation of concrete forcemain
- Tender closing on March 8, 2019 (tomorrow)







Integrated Pumping Station (Construction Contract 2)

Owner: City of Toronto

Engineer: Black & Veatch

Location: Ashbridges Bay Wastewater Treatment

Plant, Toronto

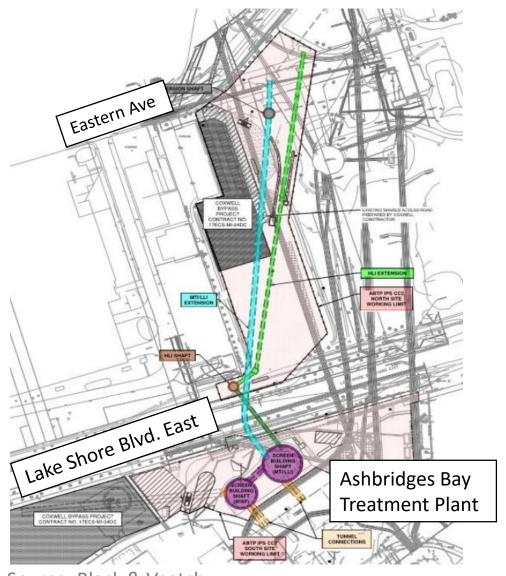
Project Description:

- 310 m long, 3.4 m internal diameter tunnel in Georgian Bay shale at a depth of approximately 25 m to be constructed by roadheader machine
- 65 m slurry microtunnel crossing of Lake Shore Blvd. East (2.4 m diameter, 8 m deep)
- Two Screen Building shafts (24 m diameter, 65 m deep and 30 m diameter, 25 m deep)
- 8 m diameter Diversion Shaft, 25 m deep
- 7 m diameter microtunnel reception shaft, 9 m deep

Project Status:

- Anticipated tender release: March 2019
- Estimated construction start: Q3 2019





Source: Black & Veatch

Snelgrove Watermains

Owner: Peel Region

Location: Brampton, ON

Engineer: GHD

Project Overview:

 Approx 3.6km of 1050mm 300mm & 600mm diameter watermain on Highway 10 (Hurontario) and Mayfield Road – tunnelling & open cut

 Geotechnical investigation ongoing – anticipated to be mainly competent till for tunnel





- Tunnelling or microtunnelling or both (TBD)
- 2 tunnel drives
- 700m on west side of Highway 10
- 45m perpendicular crossing of Highway 10
- Crossings of East Holland River, and Highway 10
- Second pass for installation of watermain pipe
- Expecting to tender June/July 2019





Halton South Georgetown Wastewater Servicing

Owner: Halton Region

Location: Milton/Halton Hills

• **Engineer**: Hatch

• **Construction**: 2020 to 2022



- 15 km long 1200mm diameter sanitary trunk sewer
- Depth ranging from 10 to 26 m
- To be constructed trenchless (Microtunnel or TBM)
- Multiple Crossings
 - Water courses
 - Union Gas Pipeline
 - CP Rail
 - Hwy 401







East to West Diversion Sanitary Trunk Sewer

Owner: Peel Region

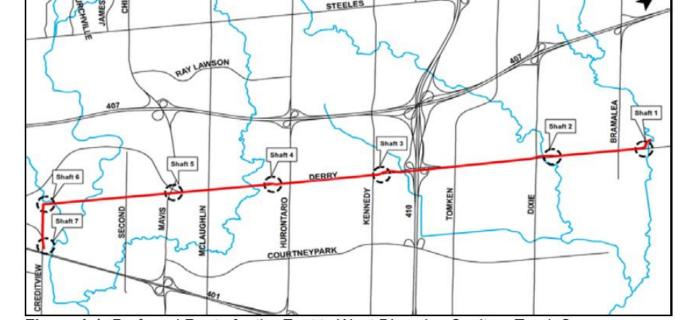
Location: Mississauga

Engineer: Jacobs

Tender: Q2/Q3 2019

Construction Completion: 2021

- New 11 km, 2.4 mm diametre trunk sewer
- Connections to the existing east trunk sewer and the west trunk sewers
- Decommissioning of the existing Meadowvale Sewer Pumping Station
- Mixed ground conditions but tunnel is primary in the Georgian Bay Shale
- Multiple Contracts







West Trunk Sewer Diversion

Owner: Peel Region

Location: Mississauga

Engineer: Hatch

Construction: 2021-2023

- Diversion of flows from the existing Credit Valley Trunk Sewer to the West Trunk Sewer via three (3) diversion areas and 2 major Trunk Sanitary Sewers
- ~5.5km of 15 45m Deep Trunk Sanitary Sewer (900/1200/1500mmØ) complete with automated diversion structures
- CCDC Style Contract







Fairbank-Silverthorn Storm Trunk Sewer System

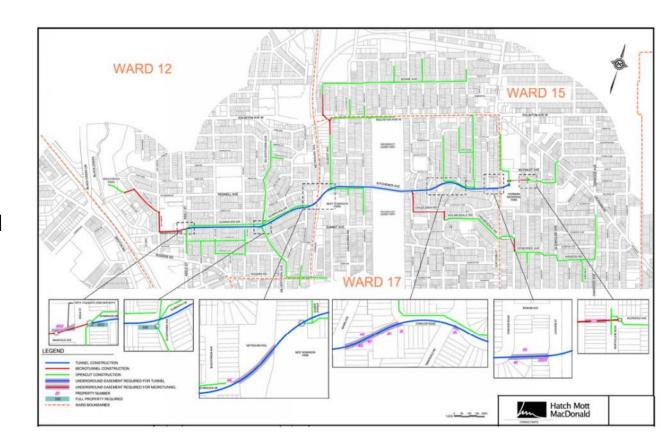
Owner: City of Toronto

Location: Toronto

Engineer: TBD

• **Construction**: 2021 to 2025

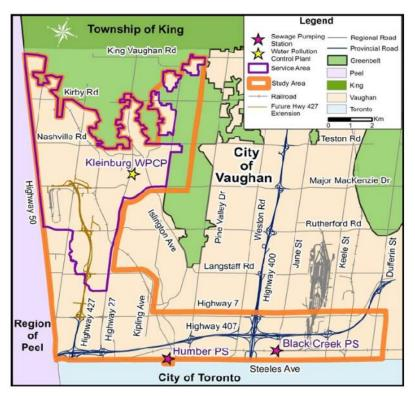
- 2.2 km long 4.0m diameter inline storage tunnel and approx. 10.5 km of sub-trunk and local collector storm sewers
- Sub-trunk and local collector sewers to be constructed via open-cut and trenchless methods (microtunnel)
- Storm sewer outfall to Black Creek
- Disconnect existing catchbasins from combined sewer and connect to new collector storm sewers
- Design and implementation of catchbasin Inlet
 Control Devices







The West Vaughan Sewage System Project – York Region



West Vaughan Class EA Study and Service Area (CDR, 2014)

The internal diameter will be 3m finished and the total length of tunnelling will be approximately 14km long.

(Source GeoData Engineering for YR)







WVSS Project compared CDR and PDR alignments and compounds

Contract	Anticipated Construction Schedule
Humber Pumping Station package	2022 to 2025
Tunnel Phase 1 package	2024 to 2028
Tunnel Phase2 package	beyond 2034

Dickinson Road Sanitary Trunk Sewer - Hamilton

Owner: City of Hamilton

Location: Hamilton, ON

Engineer: Cole

Construction: 2021 to 2025

- New 1200 mm dia x 3.7 km long gravity sewer along Dickenson Rd from Hwy #6 to about 900 m west of Nebo Rd, constructed by open-cut;
- Connecting to a new 1350 mm dia x 2.9 long gravity sewer along Dickenson Rd from the end of the above sewer to Trinity Church Rd and Golf Club Rd, constructed by tunneling;
- Connecting to a new 1350 mm dia x 3.4 km long gravity sewer along Golf Club Rd from the end of the above sewer to Regional Rd #56, also constructed by tunneling







Scarborough Subway Extension (SSE)

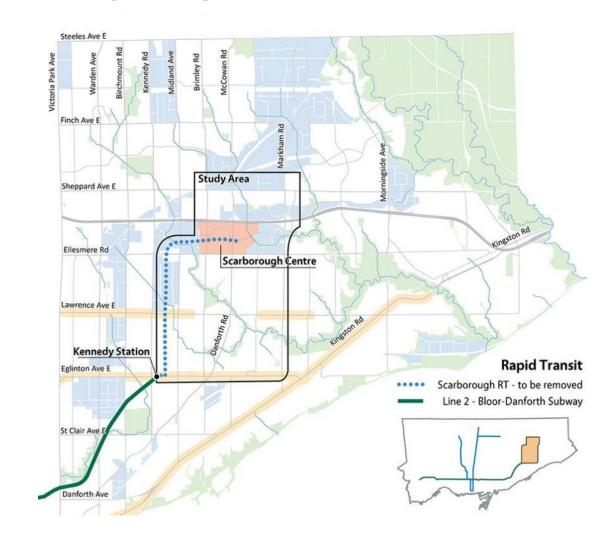
Owner: TTC

Location: Toronto, ON

Engineer: Hatch

Project Highlights:

- The extension of Line 2 from Kennedy Station to Scarborough Centre via McCowan Rd.
- The Scarborough Subway Extension will include a station west of McCowan Rd, North of Triton Rd and a large bus terminal adjacent to the station.
- Status: 60% design completed







Relief Line South (RLS)

Owner: TTC

Location: Toronto, ON

Engineer: ARUP

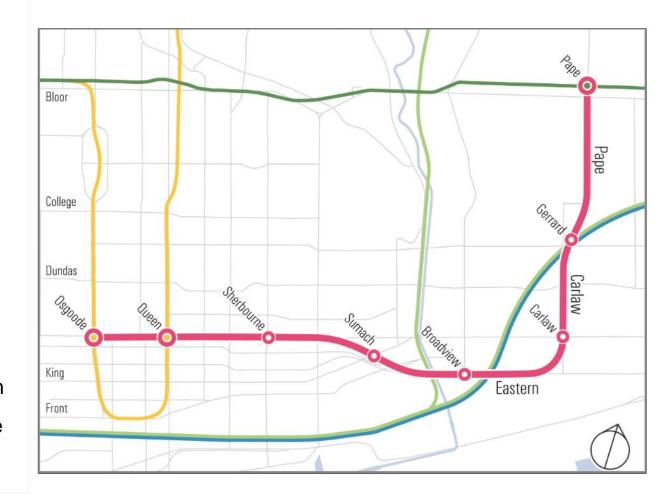
Project Highlights:

New 7.5-kilometre-long rapid transit line.

• Five (5) in-line stations

Three (3) interchange stations at:

- Pape Station on the Line 2 Bloor-Danforth Subway
- Line 1 Yonge-University-Spadina Subway at Queen
- Line 1 Yonge-University-Spadina Subway Osgoode Stations.
- Status: 30% design ongoing







Yonge Subway Extension (YSE)

Owner: TTC

Location: Toronto, ON

Engineer: Hatch

Project Highlights:

- From its current terminus at Finch Station, in the City of Toronto, to Richmond Hill Centre Station (RHCS), located in the Town of Richmond Hill
- A total length of approximately 7.4 km
- Six underground stations
- Status: 15% design ongoing







Questions?

